

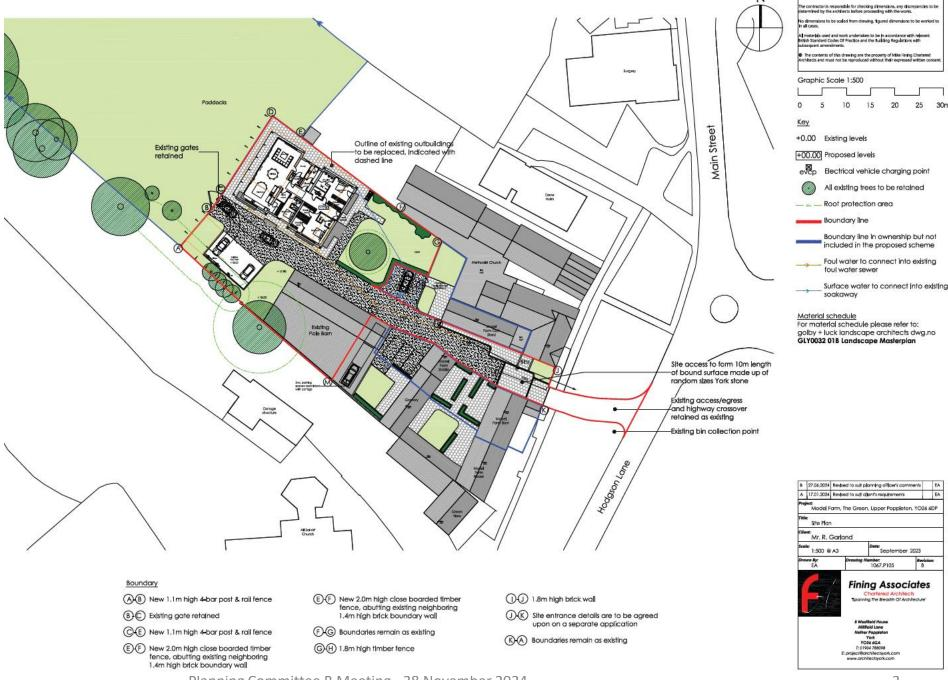
Planning Committee B

23/01704/FUL Model Farm House The Green Upper Poppleton

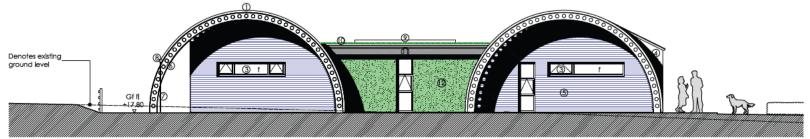
Existing site plan



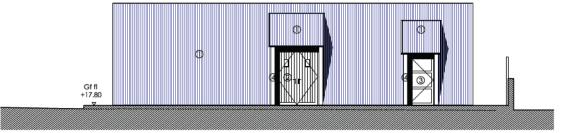
Proposed site plan



Proposed elevations 1 of 2




South elevation (side) - Nissen Huts Scale 1:100 @ A3



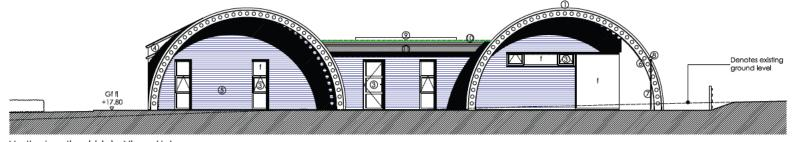
South east elevation (front) - Nissen Huts

Scale 1:100 @ A3



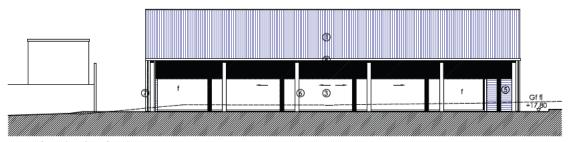


Proposed elevations 2 of 2




North elevation (side) - Nissen Huts

Scale 1:100 @ A3



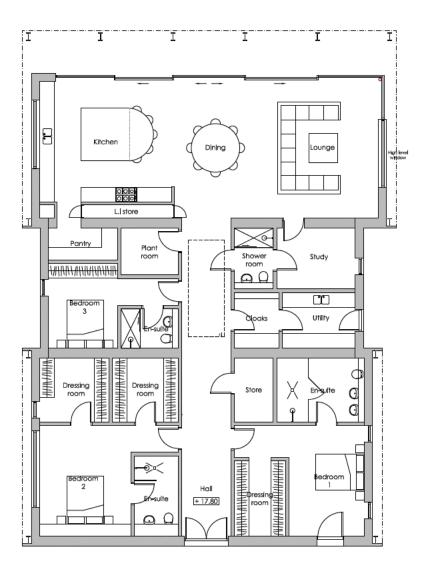
West elevation (rear) - Nissen Huts

Scale 1:100 @ A3



e contractor is responsible for checking dimensions, any discrepencies to b termined by the architects before proceeding with the works.

Proposed floor plans



Proposed floor plan - Nissen Huts Scale 1:100 @ A3



ontractor is responsible for checking dimensions, any discrepancies to be when the architects before proceeding with the works.

directions to be evaled from devator flowers diseased to be undertained.

in all cases.

All materials used and work undertalors to be in accordance with refe British Standard Codes Of Practice and the Building Regulations with subsequent amendments.

 The contents of this drawing are the property of Mike Fining Chartered Architects and must not be reproduced without their expressed written core

Graphic Scale 1:100

Schedule of areas (gia)

Site area

 m2 (gia)
 ft2 (gia)

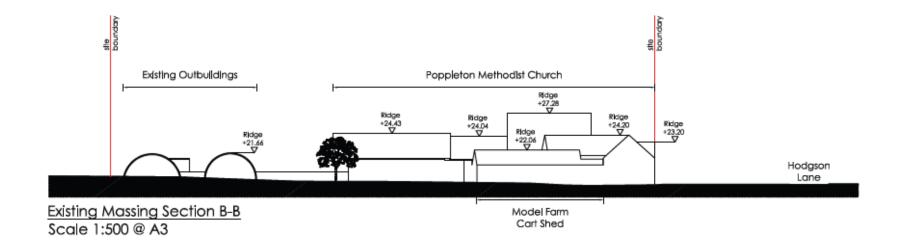
 Floor plan layout
 234.82
 2527.58


 Total gla floor area
 234.82
 2527.58

1975.52 21264.32



Existing and proposed Massing section





Existing and Proposed Hay Barn



